Fire Danger Rating System for Scotland Testing and Development

M Bruce
Firebreak Services Ltd
Oct 2013

Main uses FDRS

Fire prevention work

Preparedness activities

Key Outputs FDRS

Ignition potential (flammability)

Probable fire behaviour

"Fire intelligence"

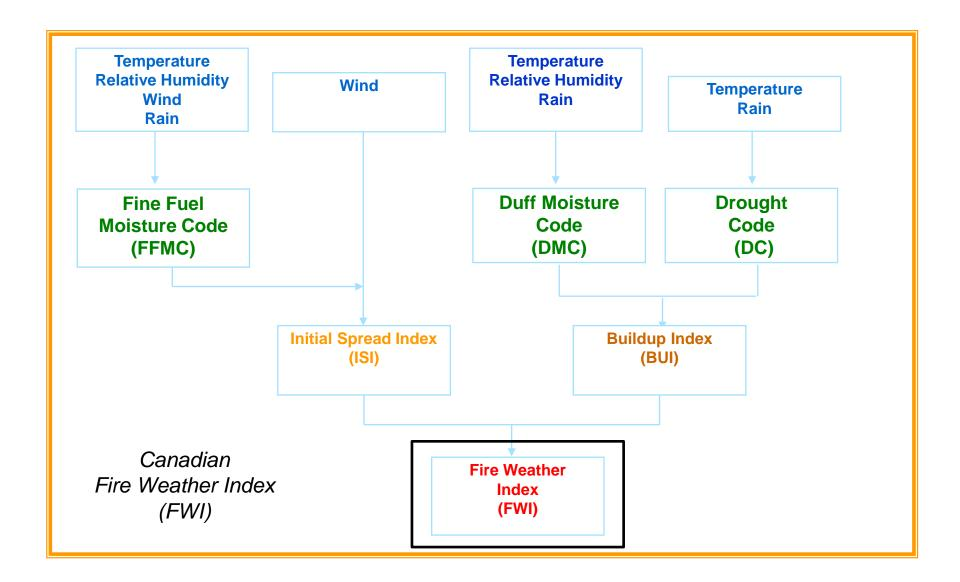
FDRS Inputs & Outputs

- Should be based on weather data that is easy to obtain
- Models that give consistent measures of fire danger over time & space, with similar environmental variables
- Should cover large areas on a broad scale
- That is interpreted by people who understand vegetation fires, before fire danger information is distributed.

Systems active in UK

- 3 active systems that cover some / all UK:
 - Met Office Fire Severity Index (MOFSI)
 - European Forest Fire Information System (EFFIS)
 - Experimental email daily local area feed
- All use Canadian Fire Weather Index (FWI) software....but give different readings

Fire Weather Index (FWI)



Upper limit of resources, FWI / FDRS "extreme" banding

- Priority for our Fire & Rescue Services
 - life, not forest/scrub
- Series of large fires & extended attack
- Lots of smouldering mopping-up existing fires
- Resources already committed / available:no reserves left!

Technology transfer & validation

- Understand the Canadian system.
- Understand your own fuel complexes
- Compare index values with your own local knowledge and experience
- Benchmarking with fuel moisture, fire tests, and case studies of wildfires
- Compare fire records with index values

FDR Errors / Validation

	Danger Rating		
True State of Nature	Low Danger	High Danger	
Low Danger	No error	Type I error— false positive	
High Danger	Type II error— false negative	No error	

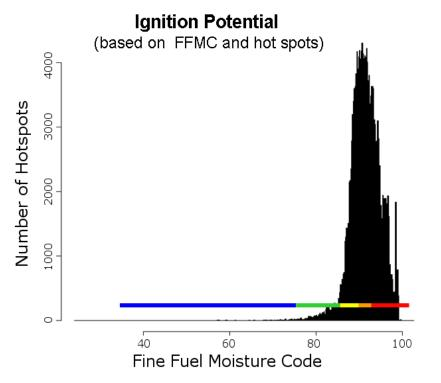
Scottish Fire Danger Rating System?

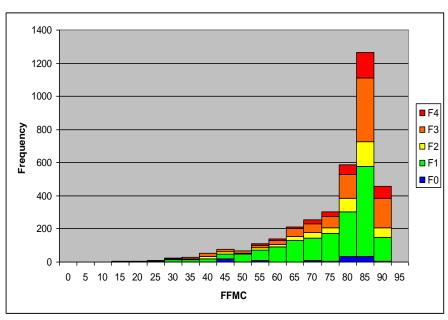
- Met Office Fire Severity Index (currently)
 - Fire index bandings developed to suit
 Countryside Rights of Way Act 2000 (England & Wales) "exceptional conditions"
 - Not available in Scotland
- Firebeaters research (Edinburgh Uni)
 - MOFSI outputs had limited correlation with fire occurrence or intensity
 - Some correlation with sub-index FFMC

Fine Fuel Moisture Code international comparisons

Global ignitions

Ignitions Scotland (Firebeaters research)





Scottish System? (cont)

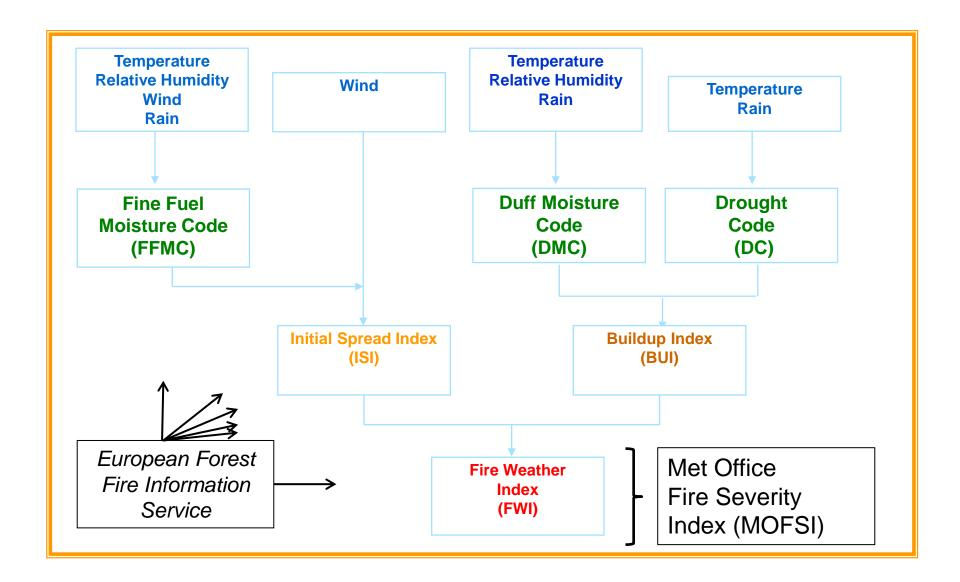
- European Forest Fire Information Service (EFFIS)
- Stengths:
 - It's free
 - 4 day forecast
 - Fire danger rating mapped
 - All sub-indexes available

Scottish System? (cont)

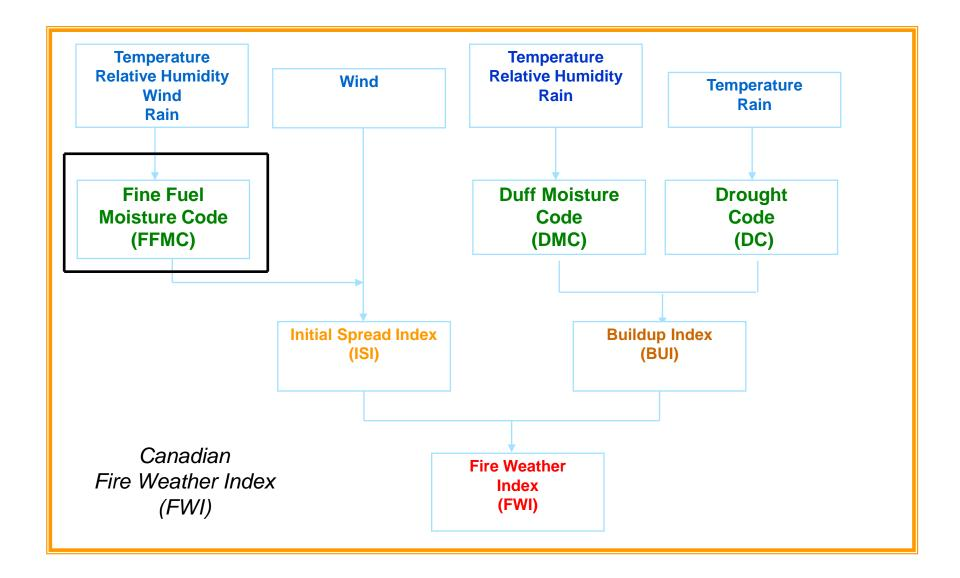
EFFIS weaknesses:

- based on weaker weather data set / forecast than MOFSI
- Each "cell" covers a very large area
- Fire danger bands set quite high for our fuels

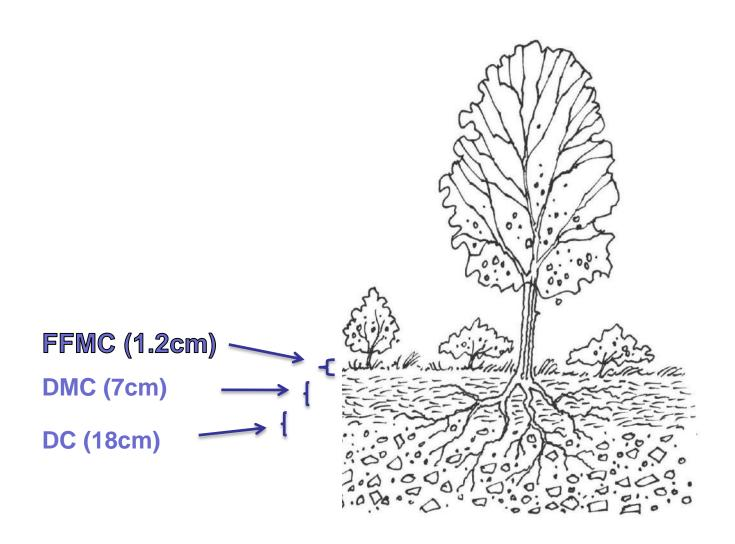
Fire Weather Index (FWI)



Fire Weather Sub-indexes



Soil Moisture Indices



FFMC fire danger bands

EFFIS FDR bands

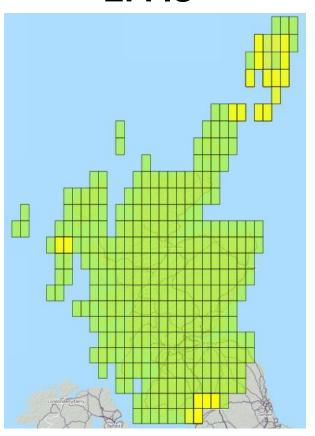
EFFIS adjusted FDR bands

- Low <82.7
- Moderate 82.7 86.1
- High 86.1 89.2
- Very high 89.2 93
- Extreme >93

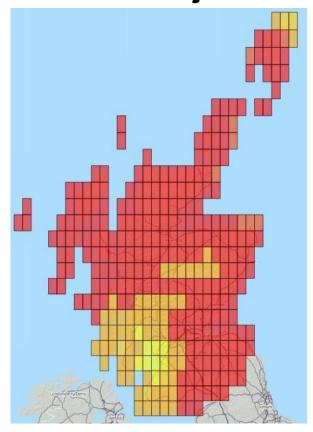
- Low <72
- Moderate 73 77
- High 78 82
- •
- Extreme >82

2nd April – FDR bands

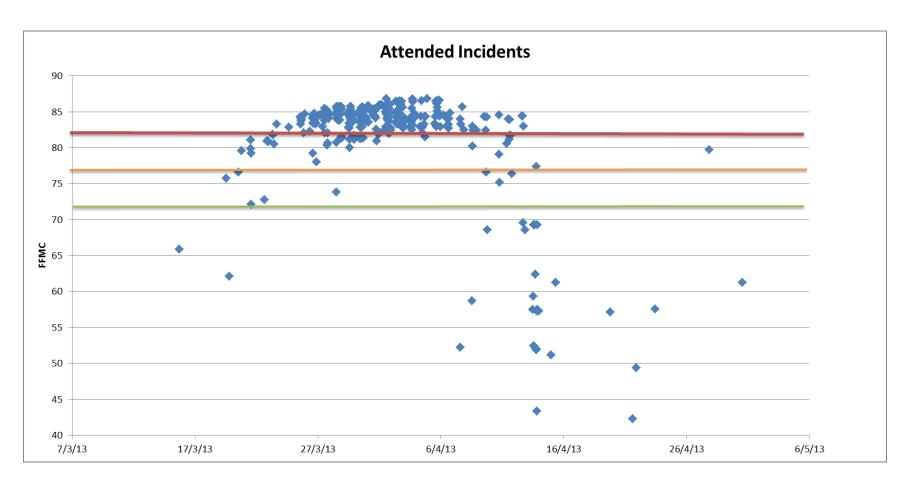
EFFIS



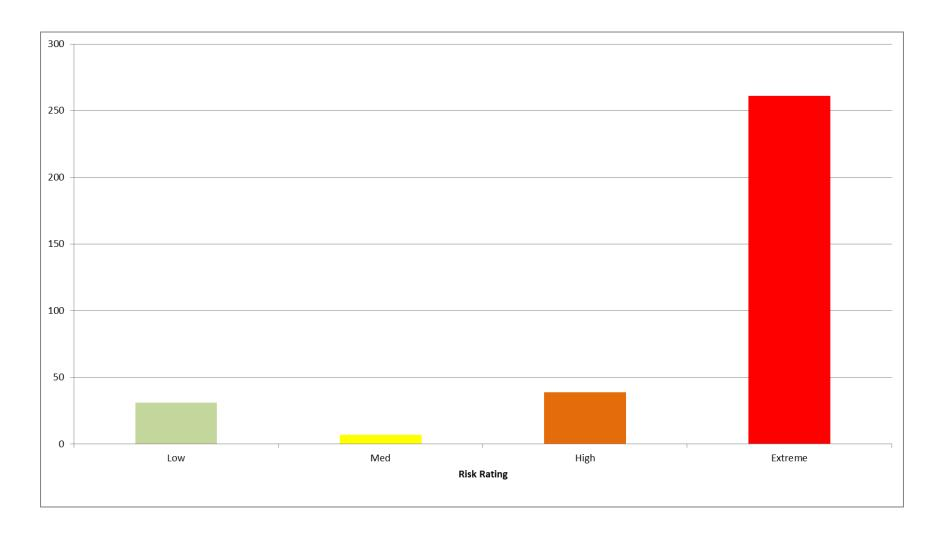
EFFIS - adjusted



NW Highlands spring 2013 fires & FFMC fire danger bands

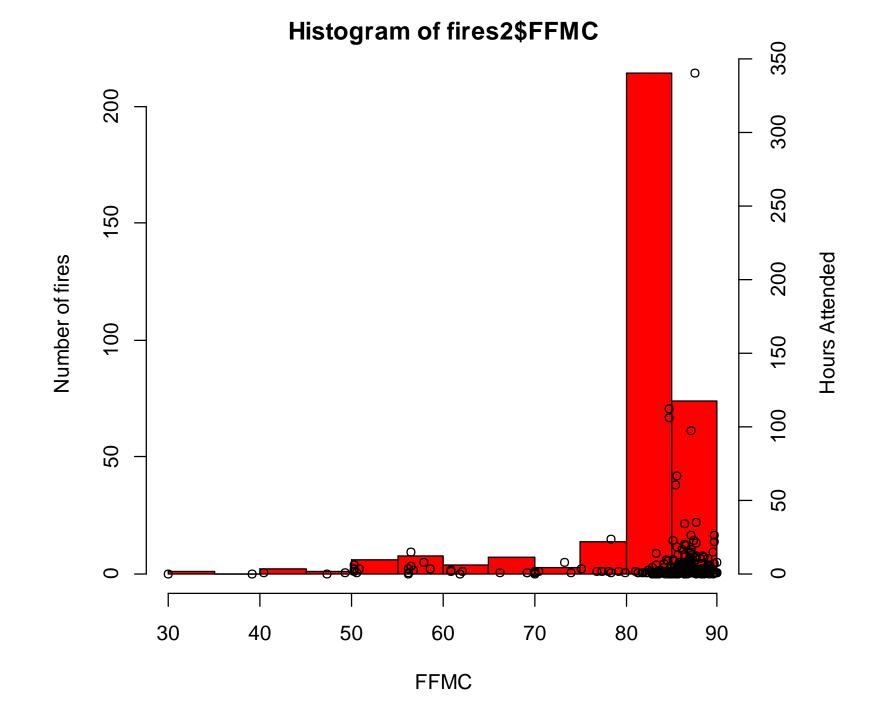


Fires & FFMC fire danger bands



Dates of large fires

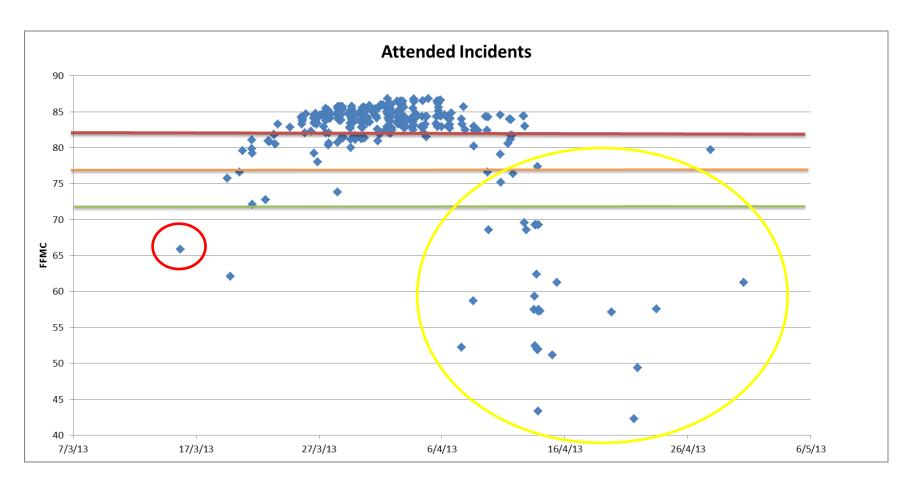
No.	Location	Area (Ha)	Date	
6	Stromeferry / Achmore		1,212	16/03/2013
1	North (Lewis)		752	27/03/2013
3	Cam Loch (A837)		182	27/03/2013
14	Loch Etive		353	27/03/2013
11	Eileen Shona / Loch Moidart		155	29/03/2013
12	Loch Sunart (east)		323	29/03/2013
13	Loch Sunart (east)		95	29/03/2013
4	Aultbea (East)		196	01/04/2013
5	Gairloch		680	02/04/2013
7	Eilan a'Cheo (Skye)		110	02/04/2013
10	Upper Banavie, Fort William		532	02/04/2013
9	Loch Eilt (east)		213	03/04/2013
2	Loch na Toll Bhaid		73	05/04/2013
8	Glenelg		310 ?	
	Total		5,186	
	Plus 25% uplift for EFFIS estimate for smaller fires		6,482	



FDR Errors / Validation

	Danger Rating		
True State of Nature	Low Danger	High Danger	
Low Danger	No error	Type I error— false positive	
High Danger	Type II error— false negative	No error	

NW Highlands spring 2013 fires & FFMC fire danger bands



Fire prevention & preparedness activity

- Establishment Scottish Fire & Rescue Service 1 April 2013
- Route for fire danger information established immediately
- Fire danger warnings issued:
 - 4 April 2013
 - 18 July 2013

Outcomes

Scotland has a "work around" FDRS

Significant responsible media coverage

Reduction in wildfire occurrence

Volunteering of private sector resources

Conclusions

- We need to invest in a Fire Danger Rating System – grounded in UK fire research
- Research needs to focus on fuel moisture
- Appropriate messages about high fire danger periods, to both land management and fire service networks work
- Trust supporting the partnership is needed
- We need to create appropriate links with the "media" to get public messages out.

Thank you

Video training on the Canadian FWI system can be found at:

http://www.youtube.com/watch?v=mdeM-cBCQJA

michael@glentanar.co.uk